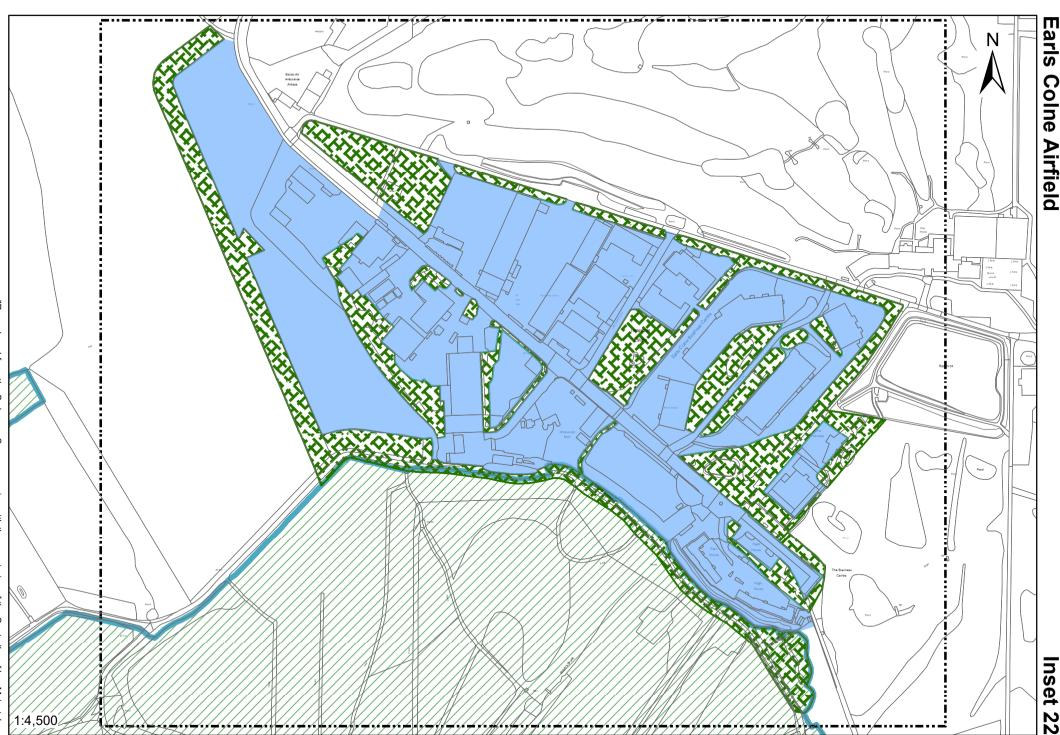
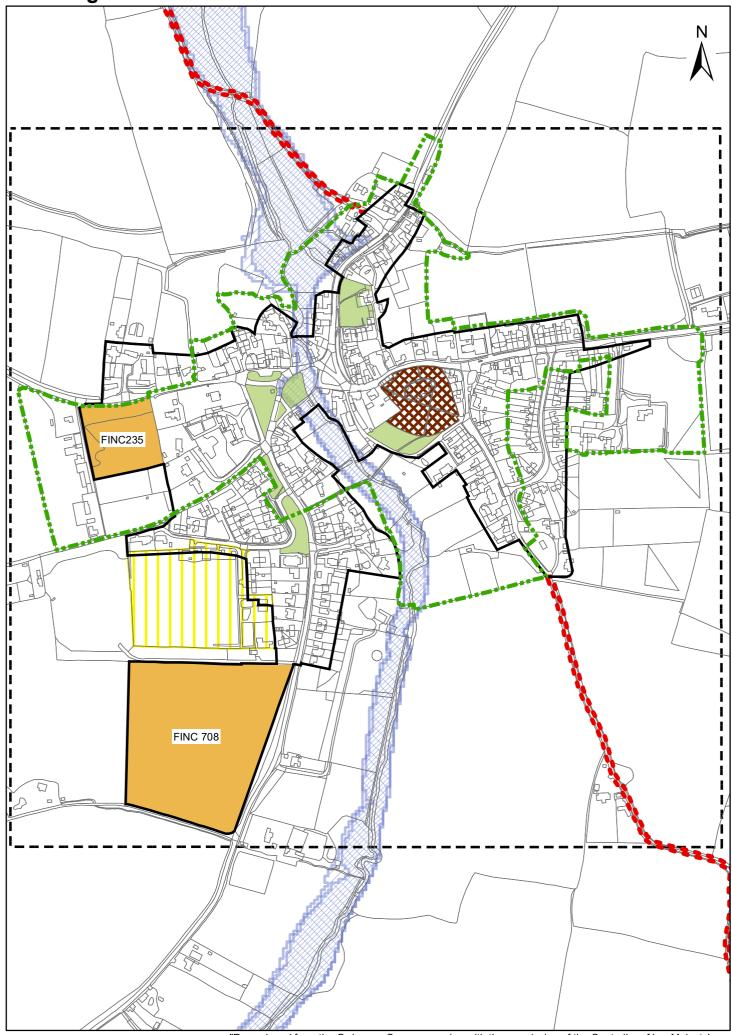
Key

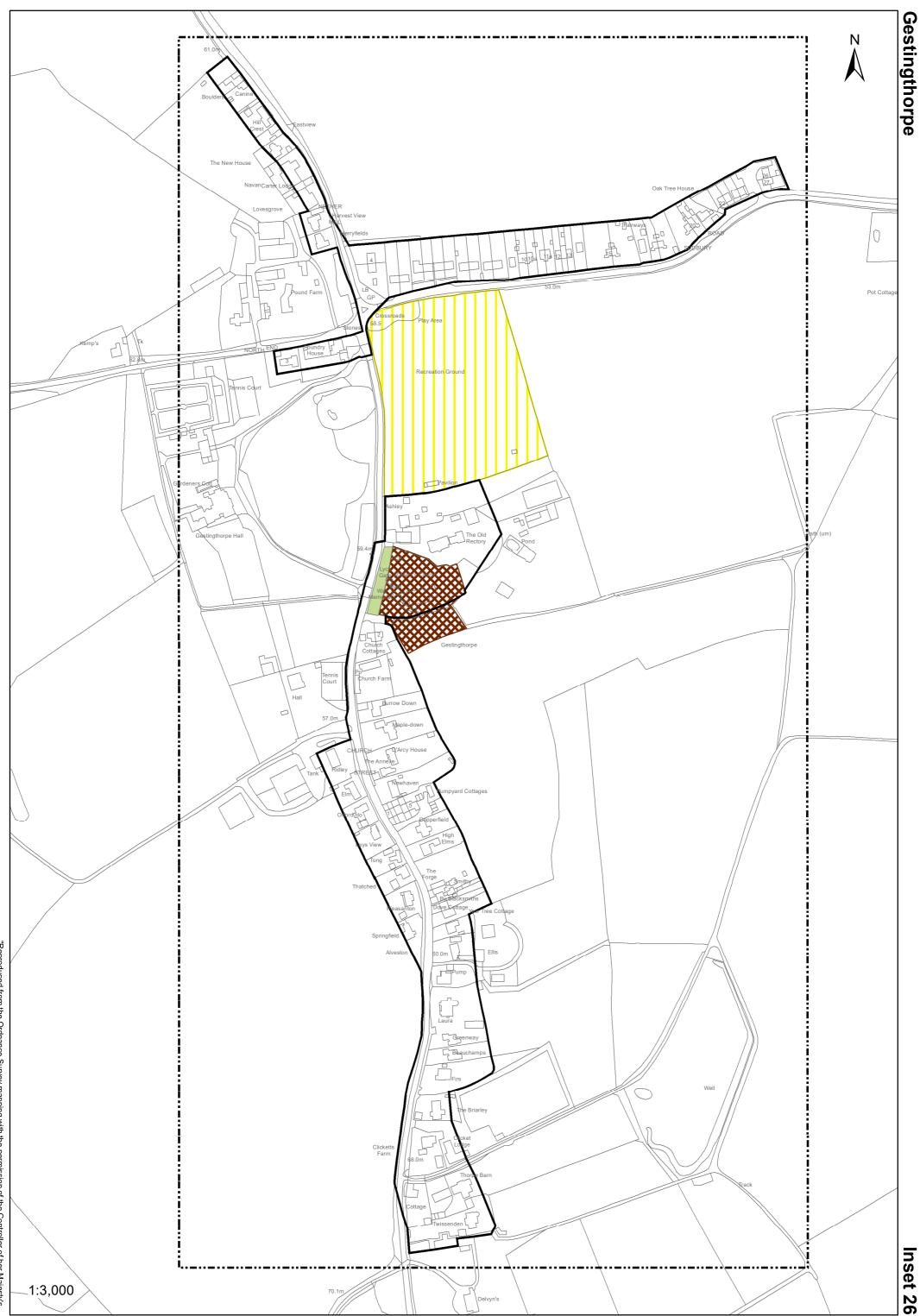
District Boundary	Strategic Growth Location	Informal Recreation
Inset Map	Residential Site 10 or more Dwellings	Allotments
Development Boundary	Specialist Housing	Visually Important Space
Conservation Area	Proposed Gypsy/Travellers Site	Structural Landscaping
Road Proposal	Business Use	Local Wildlife Site
Protected Lanes	Employment Policy Area	Cemetery/Churchyard
2033 Cycleway	Comprehensive Development Area	Local Nature Reserve
Local Centre	Special Employment Area	Green Buffer
District Centre	Vehicle Storage	Suitable Accessible Natural Greenspace
Town Centre	Transport Related Policy Area	Site of Special Scienticic Interest (SSSI)
Primary Shopping Area	Regeneration Area	Historic Parks and Gardens
Primary Frontage	Education	Scheduled monument
Secondary Frontage	Car Park	Flood Zone 2
Retail & Town Centre Uses	Community Uses	Flood Zone 3
Retail Warehousing	Leisure and Entertainment	Flood Zone 3B
Designer Outlet Centre	Formal Recreation	

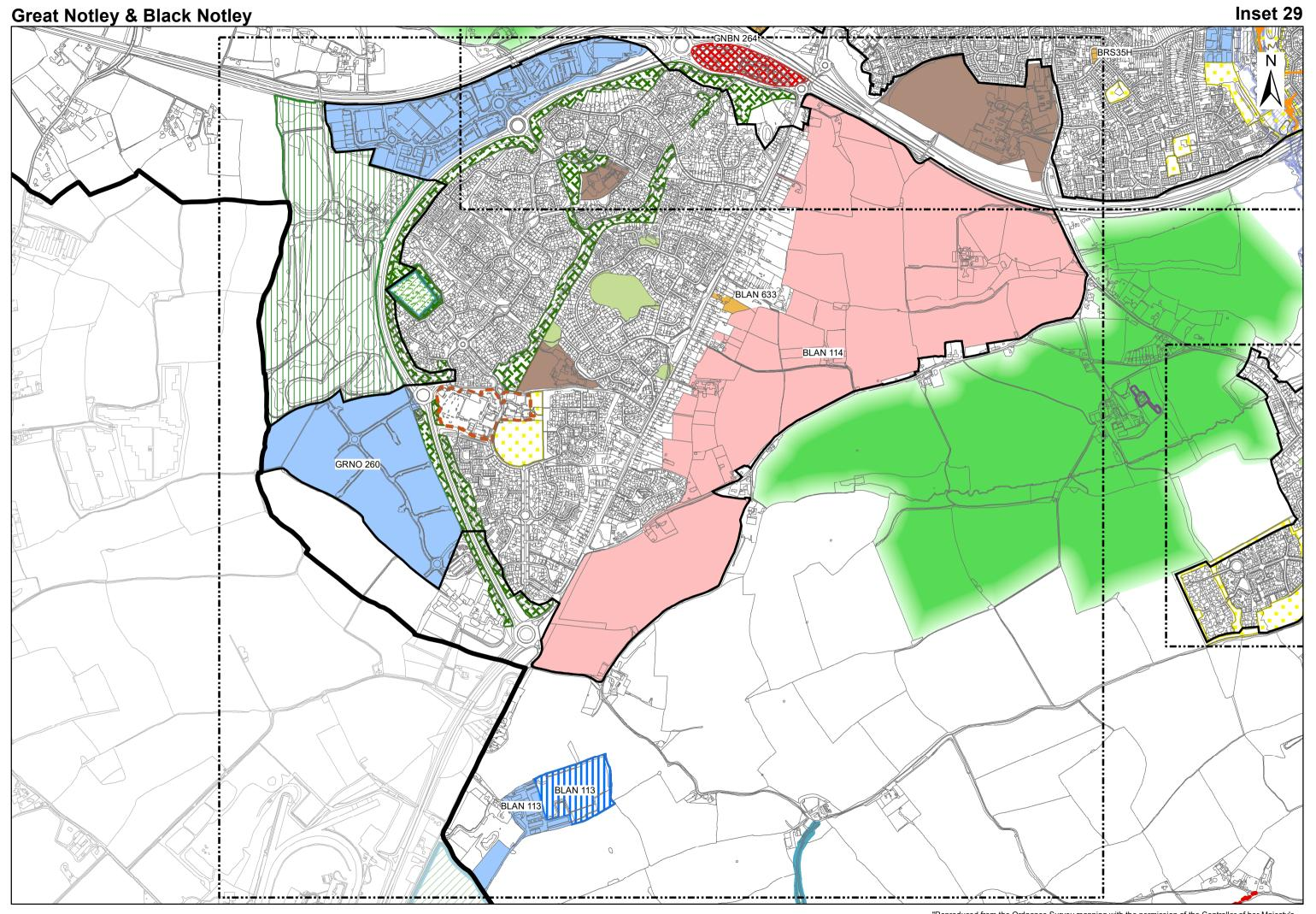


"Reproduced from the Ordnance Survey mapping with the permission of the Controller of her Majesty's Stationery Office © Crown Copyright. Unauthorised reproduction infringes Crown Copyright and may lead to prosecutions or civil proceedings." Braintree District Council O/S Licence No. LA 100018490. 2022



Foxearth Inset 25 Foxearth





1:11,500

Inset 33