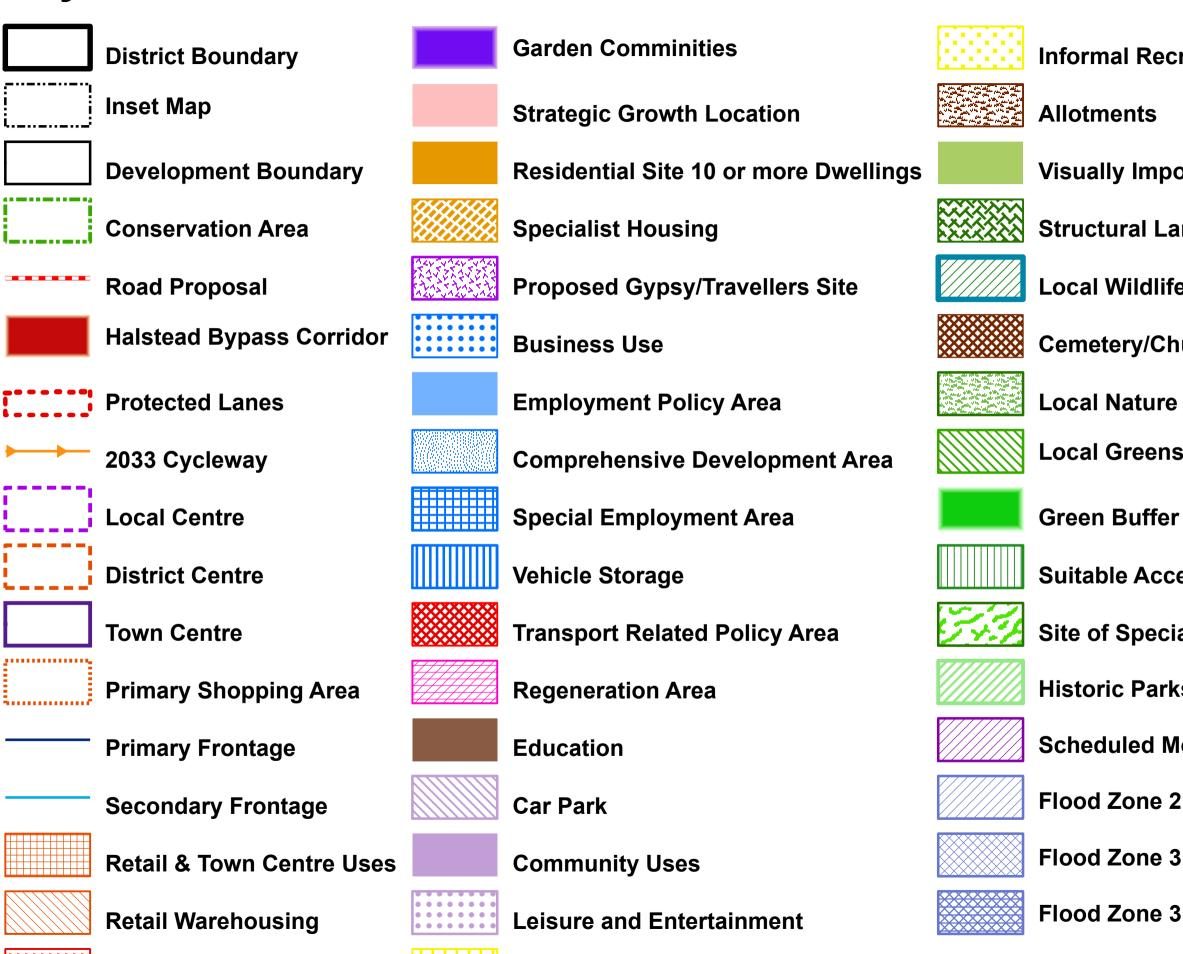
Key - Publication Draft Local Plan

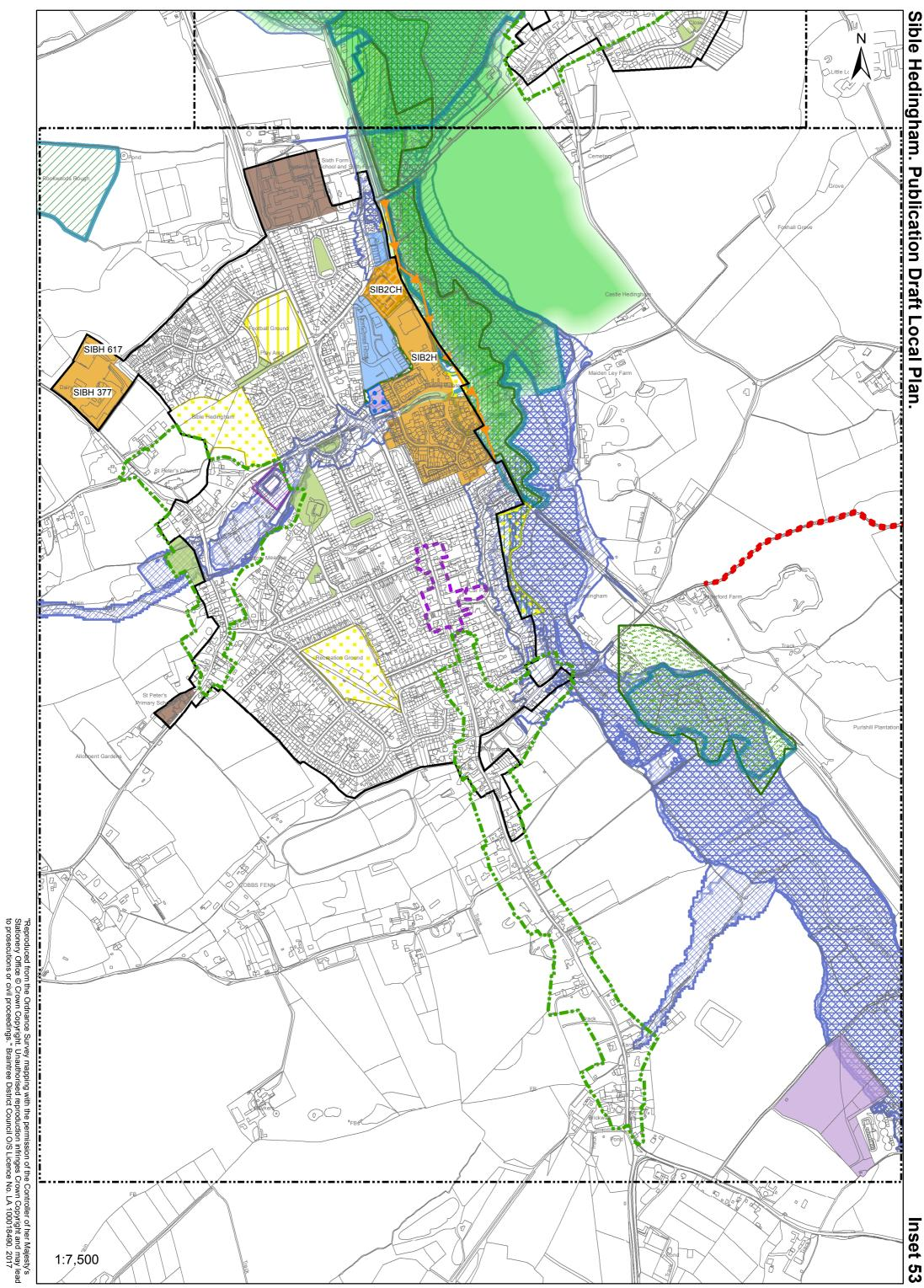
Factory Outlet Centre



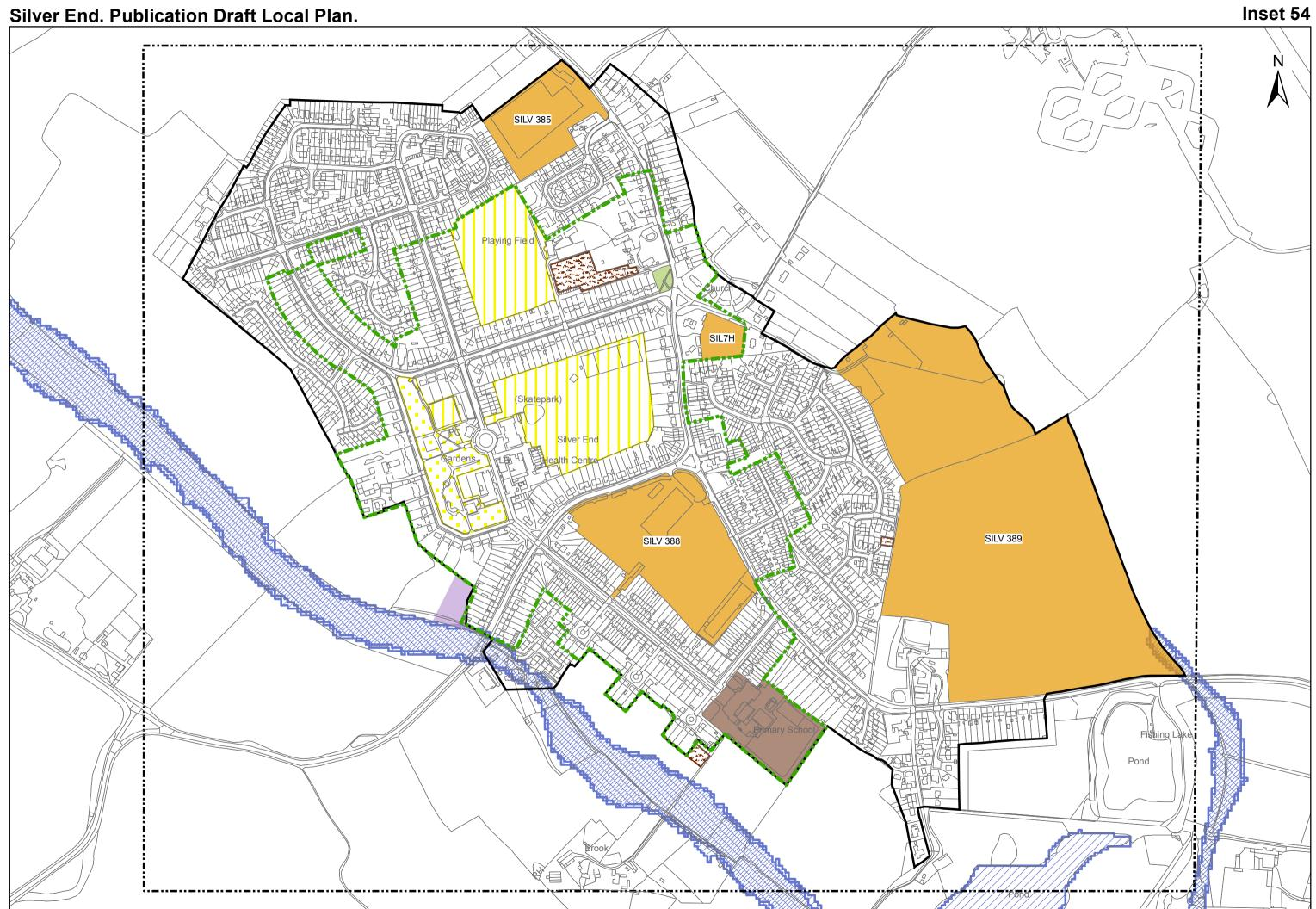
Formal Recreation

Informal Recreation

- **Visually Important Space**
- **Structural Landscaping**
- Local Wildlife Site
- **Cemetery/Churchyard**
- Local Nature Reserve
- **Local Greenspace**
- **Suitable Accessible Natural Greenspace**
- Site of Special Scienticic Interest (SSSI)
- **Historic Parks and Gardens Scheduled**
- **Scheduled Monument**
- Flood Zone 3B



Silver End. Publication Draft Local Plan.

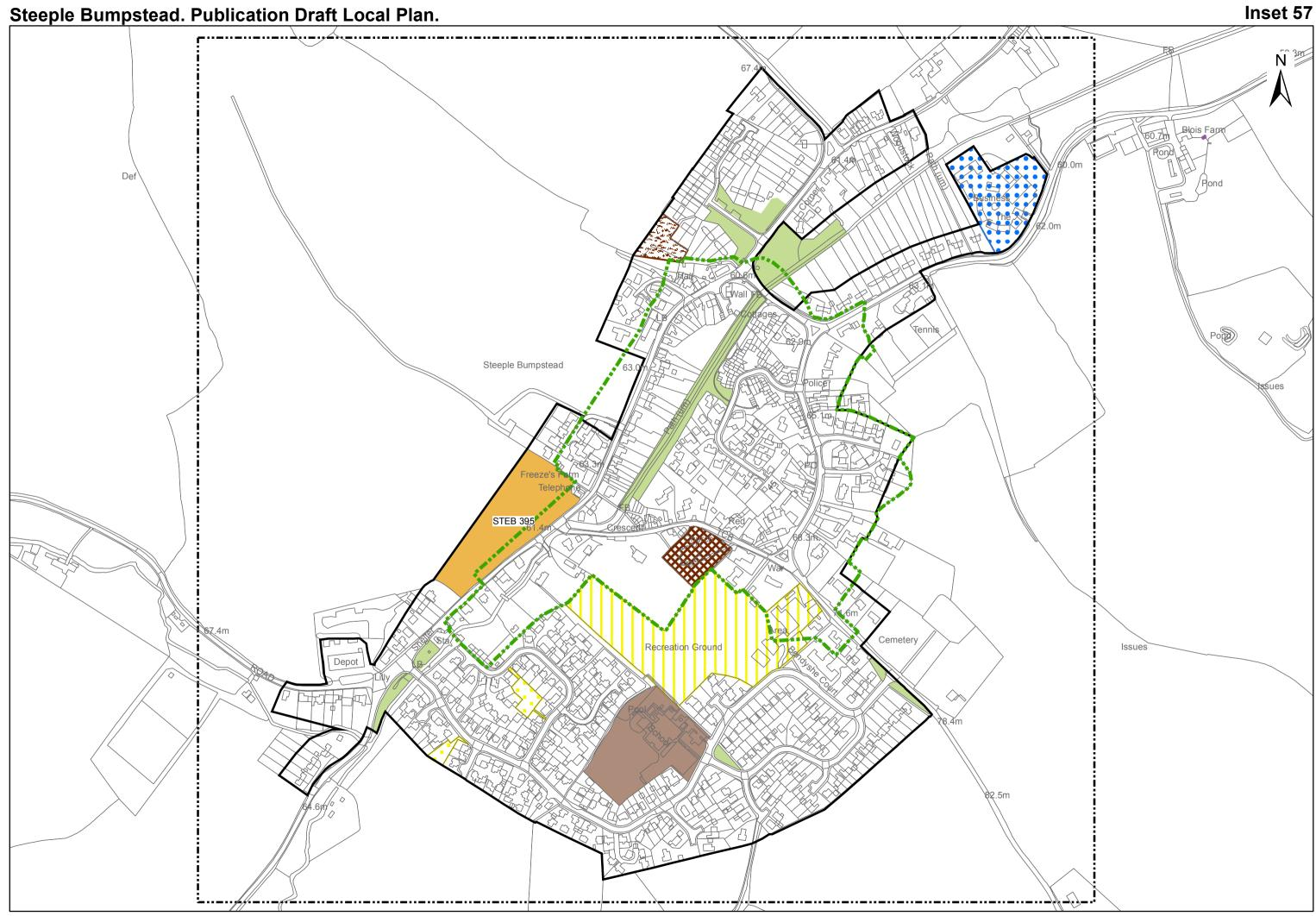


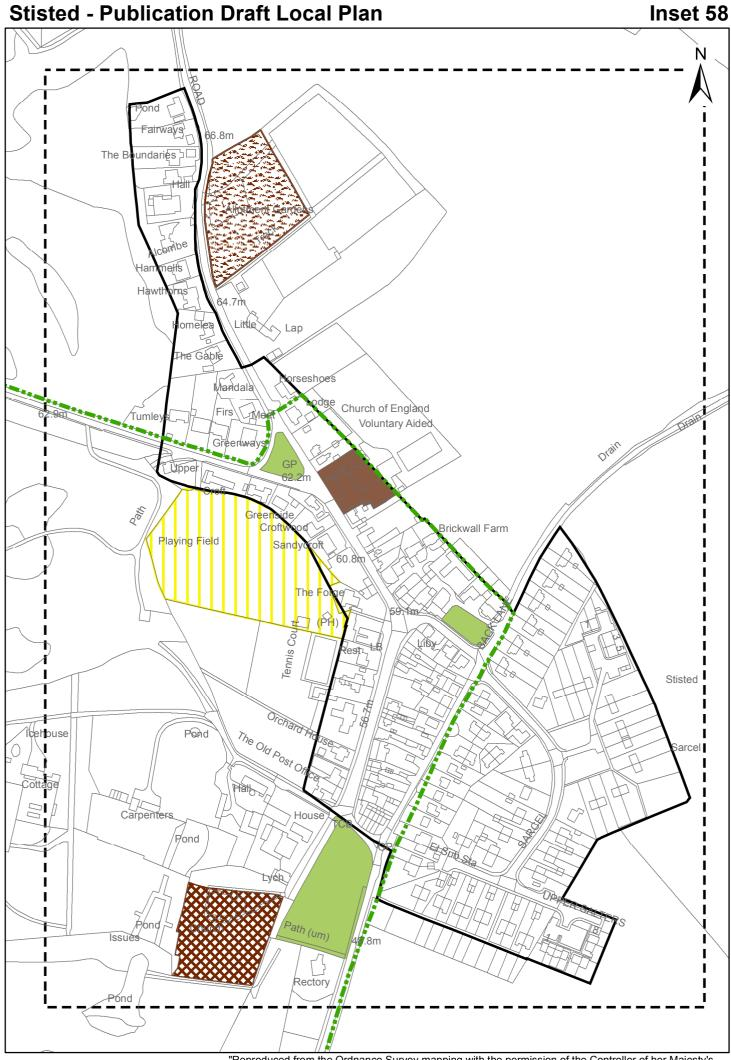
"Reproduced from the Ordnance Survey mapping with the permission of the Controller of her Majesty's Stationery Office © Crown Copyright. Unauthorised reproduction infringes Crown Copyright and may lead to prosecutions or civil proceedings." Braintree District Council O/S Licence No. LA 100018490. 2017



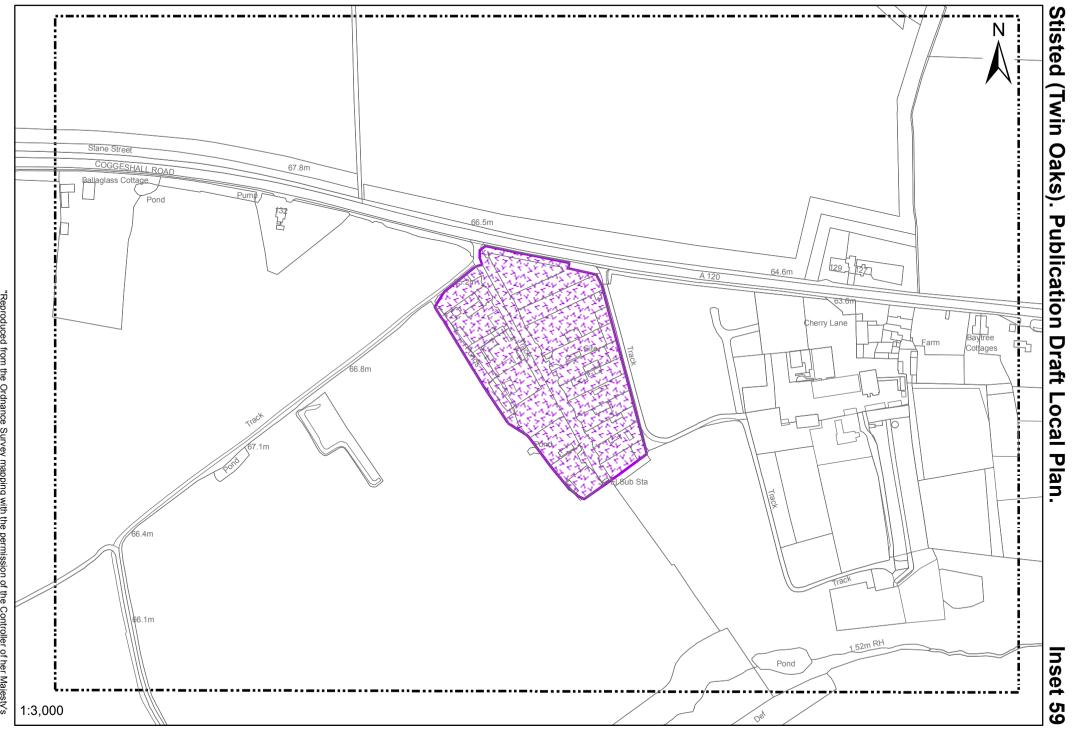


Steeple Bumpstead. Publication Draft Local Plan.

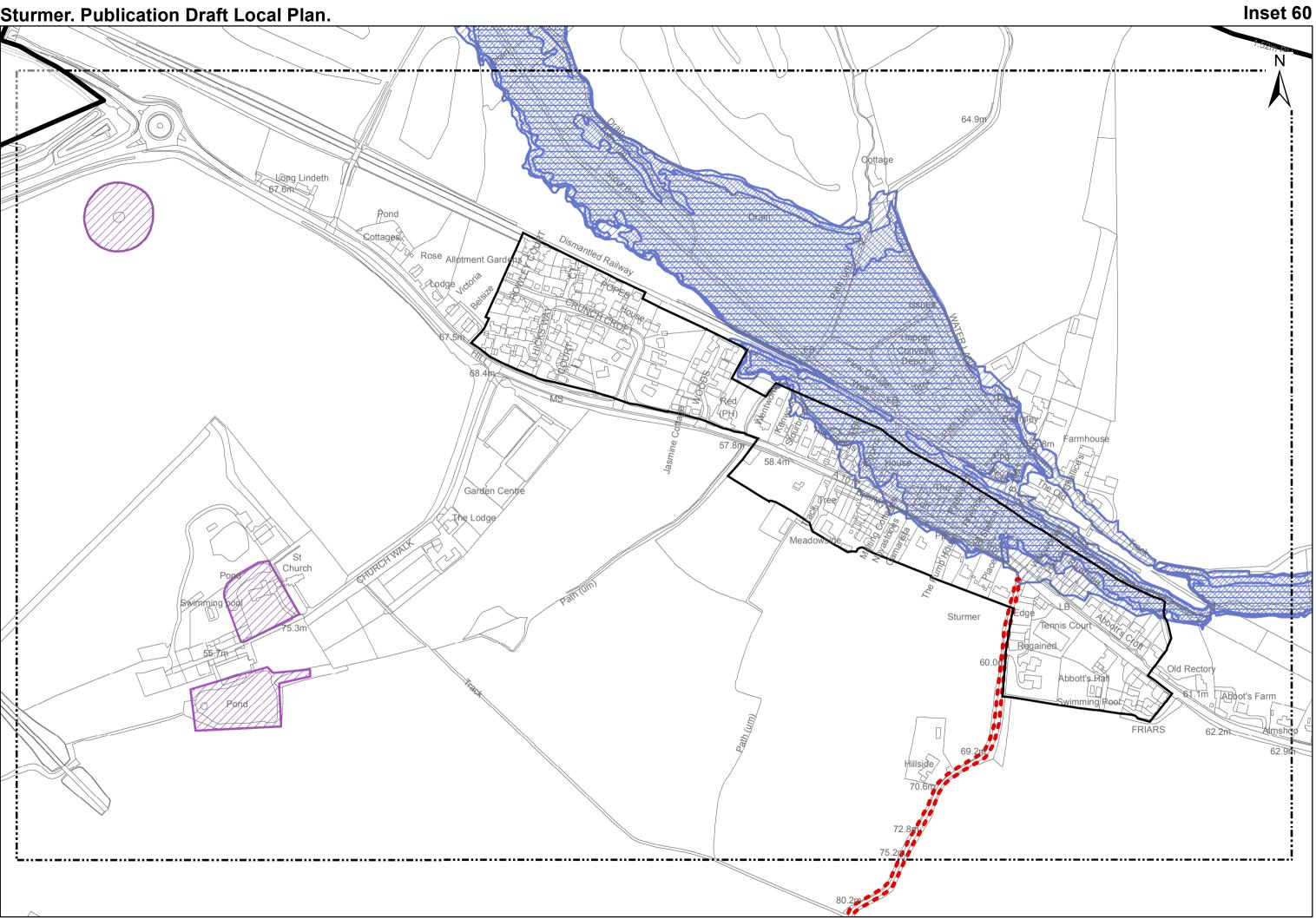




[&]quot;Reproduced from the Ordnance Survey mapping with the permission of the Controller of her Majesty's Stationery Office © Crown Copyright. Unauthorised reproduction infringes Crown Copyright and may lead to prosecutions or civil proceedings." Braintree District Council O/S Licence No. LA 100018490. 2017

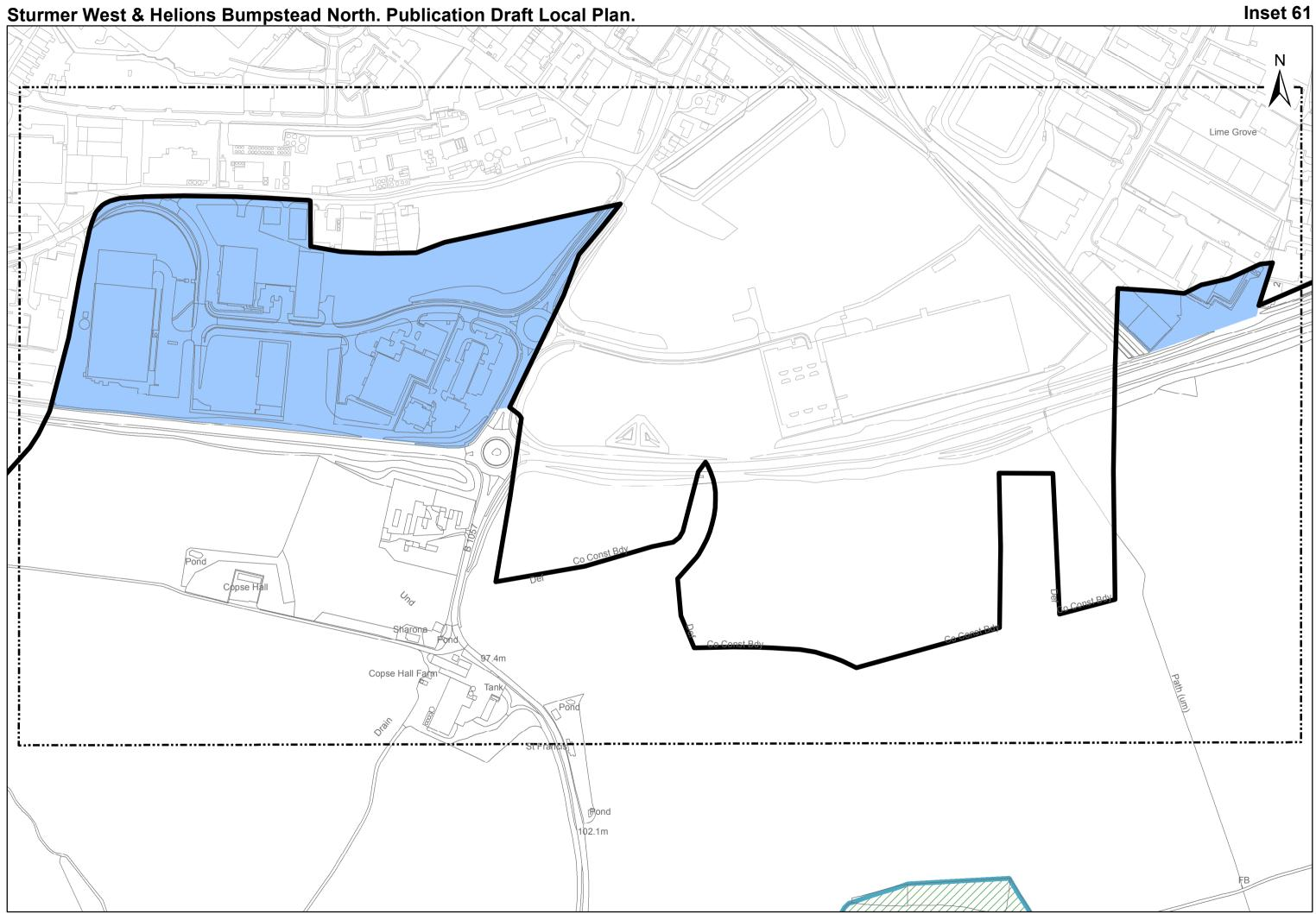




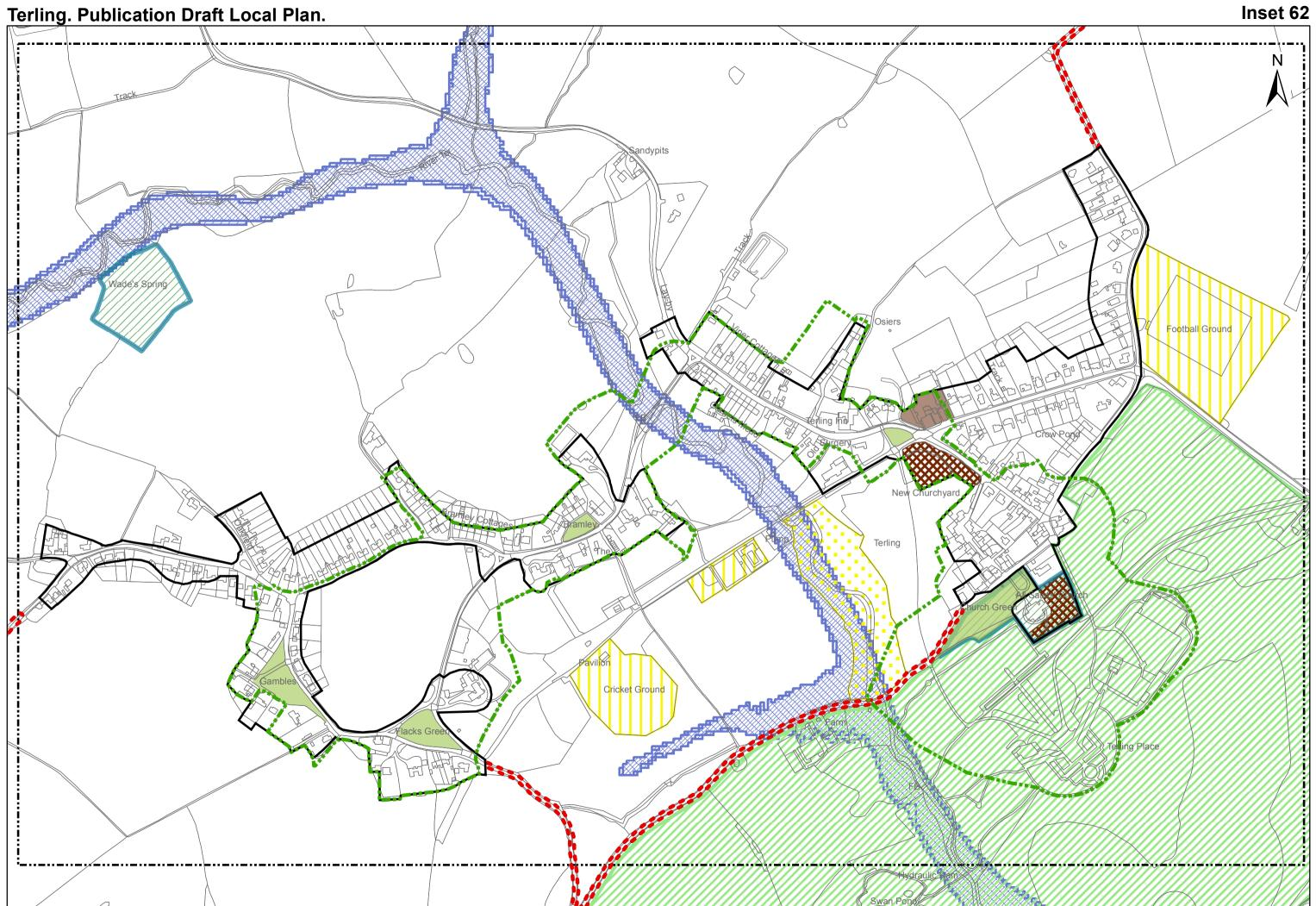


"Reproduced from the Ordnance Survey mapping with the permission of the Controller of her Majesty's Stationery Office © Crown Copyright. Unauthorised reproduction infringes Crown Copyright and may lead to prosecutions or civil proceedings." Braintree District Council O/S Licence No. LA 100018490. 2017

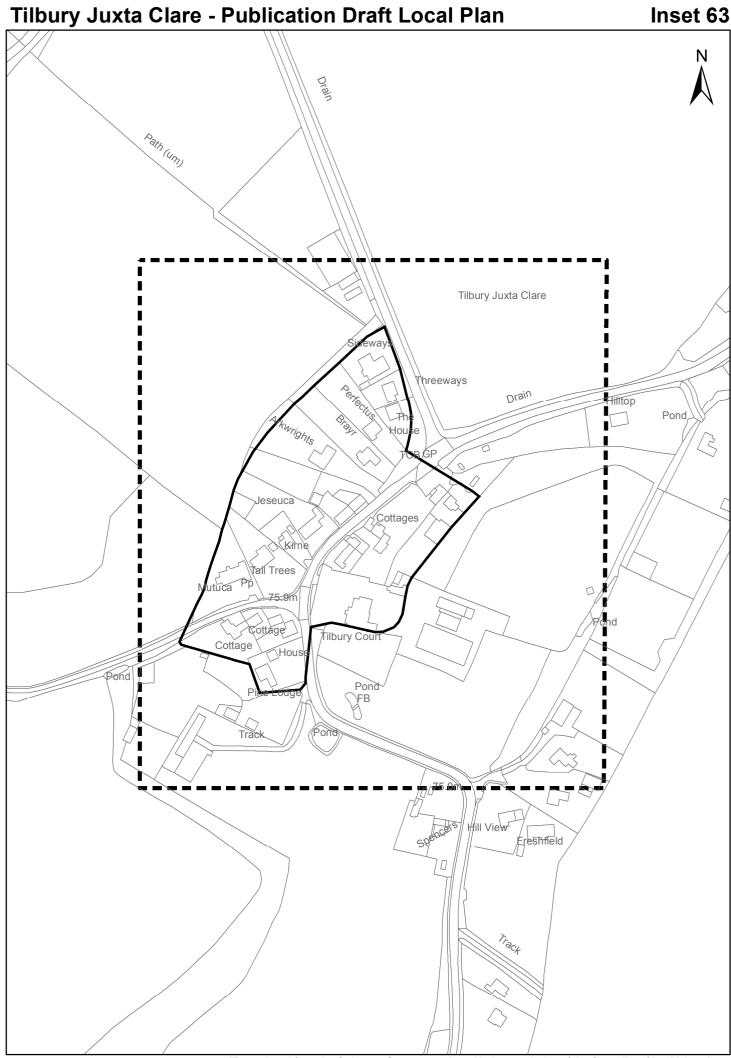
Sturmer West & Helions Bumpstead North. Publication Draft Local Plan.

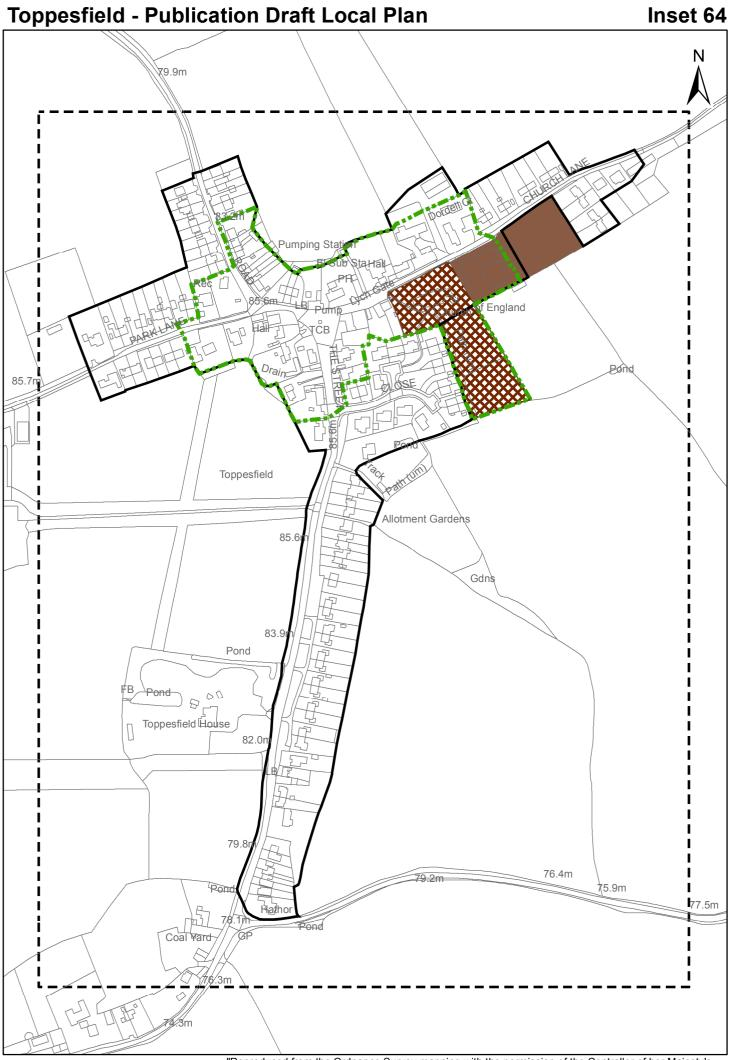


Terling. Publication Draft Local Plan.

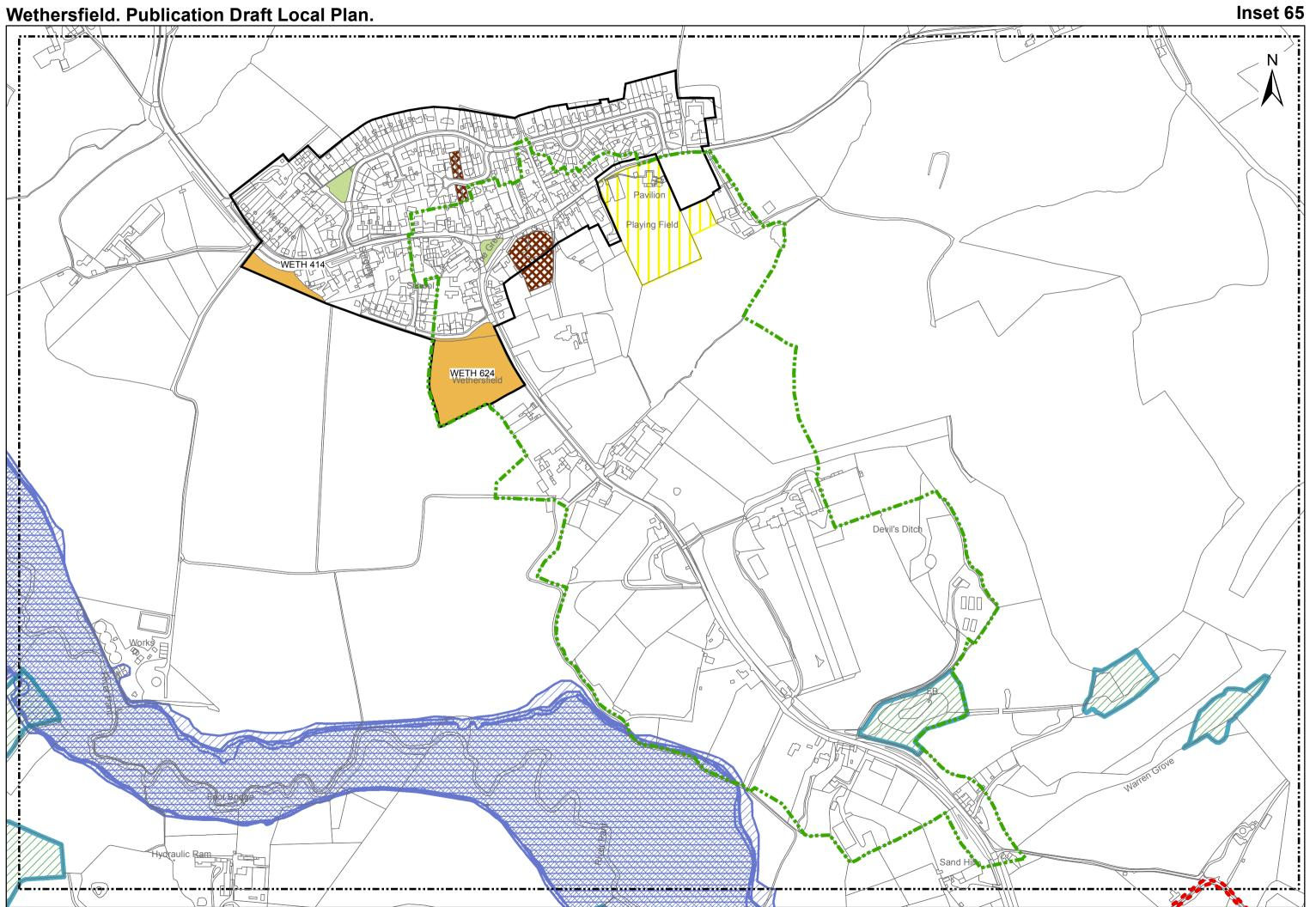


"Reproduced from the Ordnance Survey mapping with the permission of the Controller of her Majesty's Stationery Office © Crown Copyright. Unauthorised reproduction infringes Crown Copyright and may lead to prosecutions or civil proceedings." Braintree District Council O/S Licence No. LA 100018490. 2017





Wethersfield. Publication Draft Local Plan.



"Reproduced from the Ordnance Survey mapping with the permission of the Controller of her Majesty's Stationery Office © Crown Copyright. Unauthorised reproduction infringes Crown Copyright and may lead to prosecutions or civil proceedings." Braintree District Council O/S Licence No. LA 100018490. 2017

